

Gypsy Moth Management Plan, Survey Results and 2021 Defoliation Projection

April 27, 2021

Prepared for:

The Municipality of Middlesex Centre 1 Tunks Lane Komoka, ON N0L 1R0

Prepared by:

Stantec Consulting Ltd. 100-300 Hagey Boulevard Waterloo, ON N2L 0A4 Tel.: (519) 579-4410

161414073



This document entitled Gypsy Moth Management Plan, Survey Results and 2021 Defoliation Projection was prepared by Stantec Consulting Ltd. ("Stantec") for the account of The Municipality of Middlesex Centre (the "Client"). Any reliance on this document by any third party is strictly prohibited. The material in it reflects Stantec's professional judgment in light of the scope, schedule and other limitations stated in the document and in the contract between Stantec and the Client. The opinions in the document are based on conditions and information existing at the time the document was published and do not take into account any subsequent changes. In preparing the document, Stantec did not verify information supplied to it by others. Any use which a third party makes of this document is the responsibility of such third party. Such third party agrees that Stantec shall not be responsible for costs or damages of any kind, if any, suffered by it or any other third party as a result of decisions made or actions taken based on this document.

Prepared by _

(signature)

Landon Black, OALA

ISA Certified Arborist ON-1876A

Tel.: (519) 585-7263

landon.black@stantec.com

Reviewed by

(signature)

Stephen Hart, PhD, RP Bio Environmental Scientist

Tel.: (250) 216-8948

stephen.hart2@stantec.com

Approved by

(signature)

Gary Grewal, MASc., EP, ISA ISA Certified Arborist ON-2174A

Tel.: (519) 585-7442

gary.grewal@stantec.com



Table of Contents

1.0	GYPSY I	MOTH BACKGROUND	1.1	
1.1	SYMPTO	DMS, PHASES, AND IMPACTS OF INFESTATION	1.1	
1.2	GYPSY MOTH INFESTATION 2020			
	OVDOVI	MOTH POPULATION ACCECCMENT	0.4	
2.0		MOTH POPULATION ASSESSMENT		
2.1		MENT SITES INTRODUCTION		
	2.1.1 2.1.2	Site 1A – Westbrook Park		
	2.1.2	Site 1B Jefferies Road Pump Station and Thames Riverbank		
	2.1.3	Site 2 – Private Woodlot, Komoka		
0 0		Site 3 – Ilderton Trail		
2.2		ATION ASSESSMENT METHODS		
	2.2.1	Walkthrough (Meander) Survey		
	2.2.2	Modified Kaladar Plot (MKP) Survey		
2.3		TION ASSESSMENT RESULTS		
	2.3.1	Site 1A, Westbrook Park		
	2.3.2	Site 1B, Jefferies Pumphouse		
	2.3.3	Site 2, 9637 Glendon Drive		
	2.3.4	Site 3, Ilderton Rail Trail	2.6	
3.0	POPULA	ATION ASSESSMENT ANALYSIS	3.1	
	3.1.1	Defoliation Predictions for 2021		
	3.1.2	Limitations	3.4	
4.0	MANAGI	EMENT IMPLICATIONS	4 1	
4. 1	_	MANAGEMENT		
4.1 4.2		MANAGEMENT		
4.2	4.2.1	Control Methods for Small Outbreaks		
	4.2.1 4.2.2	Control Methods for Moderate to Large Scale Outbreaks		
	4.2.2	Control Methods for Moderate to Large Scale Outbreaks	4.2	
5.0	RECOM	MENDATIONS	5.1	
6.0	REFERE	NCES	6.1	
-				
LIST	OF TABLE	ES .		
Table	e 1: MKP PI	ot Host Species	2.6	
		ot Observations		
		Defoliation Prediction Model (Ganser et al., 1985)		

LIST OF FIGURES

Figure 1: Westbrook Park and Surrounding Residential Lots	2. ²
Figure 2: Jefferies Road Pump Station and Thames Riverbank	
Figure 3: Private Woodlot, Komoka	
Figure 4: Ilderton Trail	2.4
Figure 5: MNRF Gypsy Moth Monitoring Results 2020	3.2
Figure 6: MNRF Gypsy Moth Projections 2021	3.3

LIST OF APPENDICES

APPENDIX A – Gypsy Moth Survey Sites

Gypsy Moth Background April 27, 2021

1.0 GYPSY MOTH BACKGROUND

Gypsy moth (*Lymantria dispar dispar*) is a polyphagus foliage feeder native to Eurasia and was initially introduced to North America from France when several moths escaped in Medford, Massachusetts in 1869 (Liebold et al. Bull. Of the ESA). Gypsy moth has been known to be present in Ontario since its detection in 1969 (MNRF 2021). In Canada there are documented infestations in southern Ontario, southern Quebec, New Brunswick, Nova Scotia, and Prince Edward Island. In Ontario, gypsy moths are established from Sault Ste. Marie to North Bay and Mattawa (MNRF 2021). The Canadian Food Inspection Agency (CFIA) has a mandate to prevent the introduction and spread of invasive species in Canada and regulates areas where gypsy moth is established (CFIA 2021). The Municipality of Middlesex Centre is within the CFIA regulated area.

1.1 SYMPTOMS, PHASES, AND IMPACTS OF INFESTATION

Preferred host species for the gypsy moth include oak (*Quercus*), maple (*Acer*), poplar (*Populus*), and willow (*Salix*) (Mauffette et al. 1983). The Ontario distribution of gypsy moth is similar to that of oak species; however, the selection of host species is more variable than that of some other forest pests such as emerald ash borer. Gypsy moth larvae feeding often results in holes in mature leaves or complete consumption of leaves. In large outbreaks complete defoliation can occur. Feeding often occurs overnight and ceases in midsummer when the caterpillars mature. In late summer tan coloured egg masses are deposited on the trunks and stems of infested trees. Females moths cannot fly, limiting dispersal, with rates ranging from 3 to 20 km/year, but only 7 km/year in cooler climates (Liebold et al. 2001).

Gypsy moth outbreaks are cyclical with year-to-year populations varying by large margins. The Ontario Ministry of Natural Resources and Forestry (MNRF) monitors province-wide populations. According to MNRF monitoring, gypsy moth populations have peaked in 1985, 1991, 2002, 2008, and 2014 (MNRF 2021). Based on these observations the MNRF projects large outbreaks to occur in approximately 7-to-10-year cycles, similar to the United States Department of Agriculture Forest Service model of outbreaks every 5 to 0-years (USDA 2015).

A four-phase model was proposed by Elkinton and Liebhold (1990) to characterize the cyclical nature of gypsy moth populations, consisting of: innocuous, release, outbreak, and decline. During the innocuous (latency) phase, population levels and defoliation are low, with gypsy moth populations nearly undetectable except for the presence of occasional adult males (McManus and Csoka 2007).

The release (progradation) phase is characterized by rapid population growth of several orders of magnitude quickly reaching the outbreak (culmination) phase, where severe defoliation occurs. The outbreak phase typically lasts two to three years (Cloyd and Nixon 2001) and is followed by a population crash in the decline phase.

The circumstances for the decline phase are complex and likely involve several factors including weather conditions, predation, parasites, pathogens, and anthropogenic intervention (Elkinton and Liebhold 1990; Liebhold et al. 2000). Prolonged periods of cold can kill egg masses while warm, dry conditions can



Gypsy Moth Background April 27, 2021

correlate with higher populations (McManus and Csoka 2007). Precipitation has been hypothesized to play a major role in population control particularly during the period of emergence from the egg mass. The impacts of predation are not thought to be significant during the outbreak phase as the relative abundance of caterpillars is so high. Most outbreaks are thought to decline because of increased pathogens in combination with additional factors (USDA, 2015). It is common for outbreaks to be sustained for 2-3 years as this period acts as lag time for predation and pathogen abundance to increase and overtake the number of pests, while reproduction success declines with increasing density (Elkinton and Liebhold 1990). Several factors are likely to be interacting at once depending on the geographic scale of measurement with small sub populations expanding in number while others are in decline.

The primary concern of gypsy moth outbreaks are impacts caused by defoliation to trees and shrubs with up to 3M ha defoliated in North America annually (Mcmanus and Csoka 2007). This defoliation and the adverse health impacts on host trees can have impacts on the environment, health, and economic interests beyond the scope of this report. In general, healthy trees can withstand intense defoliation events without mortality. Successive years of defoliation deplete energy stores within trees and can cause branch or entire tree mortality as well as reduced growth in preferred host species such as oaks (Naidoo and Lechowixz 2000). The presence of additional environmental and physical stressors such as root zone compaction or drought can exacerbate the impacts of defoliation and hasten tree decline.

1.2 GYPSY MOTH INFESTATION 2020

The MNRF conducted aerial surveys in July 2020 to monitor gypsy moth outbreaks. Defoliation reports were verified with field surveys and laboratory analysis. Defoliation was observed to have increased substantially in 2020 (586,325 ha) over 2019 (47,203) (MNRF, 2021). This increase appears to have been widespread with all MNRF regions reporting increases. Middlesex Centre is located within the Aylmer MNRF district which reported an increase in defoliation from 37,551 ha in 2019 to 99,387 ha in 2020 (MNRF, 2021).



Gypsy Moth Population Assessment April 27, 2021

2.0 GYPSY MOTH POPULATION ASSESSMENT

As a result of defoliation in several noticeable areas within Middlesex Centre, the municipality undertook an aerial spraying program aimed at reducing the gypsy moth caterpillar populations. The program focused on Westbrook Park and was executed by The Davey Tree Expert Company. In January 2021, Stantec was retained to complete a population assessment on Westbrook Park to assess the efficacy of the spraying program. To assess the population more generally, three additional control sites were selected. Plot sample locations are available in Appendix A.

2.1 ASSESSMENT SITES INTRODUCTION

2.1.1 Site 1A – Westbrook Park

Sites 1A and Site 1B were designated as such because they are near one another (less than 500 m) which was assumed to increase the chance of population crossover. Site 1A is a woodlot within Westbrook Park. The park and the surrounding residential lots were subject to aerial spraying in 2020 as the outbreak was observed to be severe there wea concern for tree impacts to public and private trees. Westbrook Park is predominantly open space consisting of turfgrass, however the small woodlot in the park shares a boundary with several wooded residential lots.



Figure 1: Westbrook Park and Surrounding Residential Lots



Gypsy Moth Population Assessment April 27, 2021

2.1.2 Site 1B Jefferies Road Pump Station and Thames Riverbank

Site 1A is surrounded by suburban residential streets, however the Thames River riparian area (Site 1B) is less than 500 m away from the site. This area was selected for study as a potential gypsy moth population reservoir where elimination of the satellite population in Site 1A would have little impact on the local population. The riparian area has potential to provide a corridor of consistent treed habitat to access new treed areas.



Figure 2: Jefferies Road Pump Station and Thames Riverbank



Gypsy Moth Population Assessment April 27, 2021

2.1.3 Site 2 - Private Woodlot, Komoka

Access to a private woodlot was granted where the landowner employed several gypsy moth control techniques but did not utilize aerial spraying. Controls including pheromone traps, adhesive and non-adhesive bands were observed. This site was selected as a control to compare alternative control techniques to aerial spraying deployed on Site 1A.

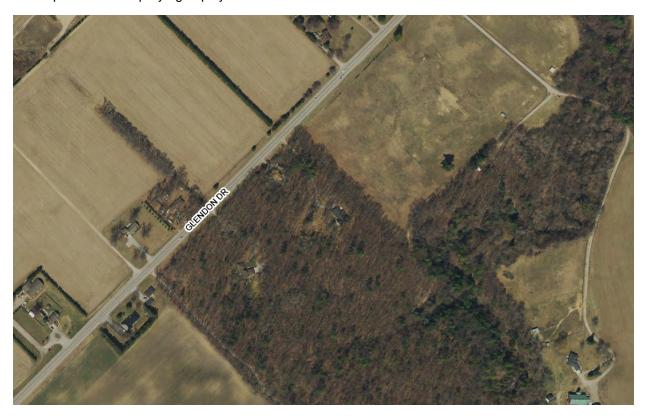


Figure 3: Private Woodlot, Komoka



Gypsy Moth Population Assessment April 27, 2021

2.1.4 Site 3 – Ilderton Trail

Site 3 was selected as a control site on University of Western Ontario lands where a gypsy moth outbreak was known to have occurred, but no known controls were deployed.

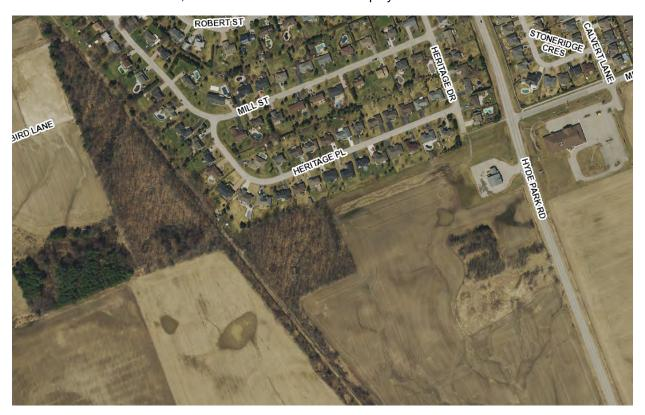


Figure 4: Ilderton Trail

2.2 POPULATION ASSESSMENT METHODS

Gypsy moths deposit eggs in masses of up to 1,000 eggs in mid-to-late summer. Preferred locations for eggs include tree stems, branches, logs, fences, and many surfaces in the landscape. The egg masses remain in-situ until emergence the following spring. This provides a long window of time to assess the population and is reliable as old and new egg masses are easily differentiated by colour. Egg mass length along the longest axis is another reliable measurement with larger egg masses indicating an increasing population and smaller masses indicating population decline (Nealis and Erb 1993).

Gypsy moth populations were assessed using a two-step observation technique consisting of a walkthrough of the site followed by plot sampling. The collected data was entered into a Microsoft Excel database for analysis. Predicted defoliation values for 2021 were developed based on the United States Department of Agriculture (USDA) defoliation prediction model using egg mass counts as the primary input (Ganser et al., 1985). Plot locations were recorded using a Trimble R1 GNSS unit relaying to an Apple iPhone and saved in ESRI Collector. The resultant shapefiles were downloaded and placed on



Gypsy Moth Population Assessment April 27, 2021

drawings created in AutoCAD. Observations were made on February 22 and February 24, 2021 at the four sites.

2.2.1 Walkthrough (Meander) Survey

The objective of the walkthrough was to qualitatively assess the general population of gypsy moths and to understand the distribution of potential host species. During the walkthrough, observers counted visible egg masses, and recorded the host tree species as well as the dominant canopy tree species in the woodlot. Upon arrival to a site, Stantec Staff conducted a walkthrough and recorded general information pertaining to the site including the following:

- · Species of canopy trees observed
- General size ranges of trees observed
- General presence or absence of gypsy moth egg masses

2.2.2 Modified Kaladar Plot (MKP) Survey

Following the walkthrough, Stantec staff selected plot areas for MKP observations. Selection of MKP sites was based on the presence of preferred host species as identified in the literature. Oak species were used where they were present followed by other angiosperms including apple (*Malus*), beech (*Fagus*), poplar (*Populus*), birch (*Betula*), walnut (*Juglans*), and maple (*Acer*).

The MKP areas were marked out as 10 m x 10 m plots (100 m²) (MNRF 1999). Within each 100 m² plot all egg masses were counted. Plot trees were surveyed by examining the trunk and scanning the entire tree, from base to crown, using binoculars. All egg masses observed on the tree, both old and new, were recorded. Data collected included:

- Egg Mass Size (where accessible for measurement)
- Egg Mass Location on Host
- Host Species
- Host Size and Health
- Host Location

A total of 3 MKPs were sampled at Site 1A, 2 at Site 1B, 4 at Site 2, and 2 at Site 3. Oak species were observed and sampled as hosts at Site 1A and Site 2. Alternate preferred angiosperm species were sampled in each site with one gymnosperm (pine – *Pinus* genus) sampled at Site 2. Host species used for MKP samples are listed in Table 1. Egg masses that were accessible were measured along the longest axis and categorized based on the following criteria: large = greater than 30 mm, medium = 30 mm to 20 mm, small = less than 20 mm (Nealis and Erb, 1993). MKP plots are 1/100th of a hectare and the egg masses per hectare numbers noted in Table 2 are extrapolations based on this standard size.



Gypsy Moth Population Assessment April 27, 2021

Table 1: MKP Plot Host Species

Family	Genus	
Fagaceae (beech family)	Quercus (oak)	
Pinaceae (pine family)	Pinus (pine)	
Rosaceae (rose family)	Prunus (cherry)	
Sapindaceae (soapberry family)	Acer (maple)	

2.3 POPULATION ASSESSMENT RESULTS

2.3.1 Site 1A, Westbrook Park

Three (3) MKPs were created for this site. The MKPs were dominated by cherry (*Prunus*) and oak (*Quercus*) trees as hosts. Plot 3 recorded the highest number of egg masses (160) and Plot 1 recorded the lowest (15). Most egg masses in all plots appeared old, as they were bleached and frail to the touch, indicating they were likely from previous years. However, most of the egg masses were large (greater than 30mm on the longest axis). Six (6) egg masses that appeared new based on colour and texture were observed in plot 3 and one (1) egg mass was observed in plot 2.

2.3.2 Site 1B, Jefferies Pumphouse

Two (2) MKPs were created for Site 1B. After the initial walkthrough, a maple (*Acer*) and aspen (*Populus*) dominated stand was selected for MKP sampling. Most of the egg masses observed were less than 15 mm. This site recorded the lowest number of egg masses for both plots at all sites. Based on colour and texture, the three (3) egg masses observed on both plots appeared to be old.

2.3.3 Site 2, 9637 Glendon Drive

Site 2 had pheromone traps established in summer 2020. The traps attract gypsy moths which impact egg mass survey results, as most insects prefer the tree with the trap. However, the woodlot is large and dominated by oak trees, therefore 4 MKPs were created on site. Oak was the dominant host for plots 1, 2 and 3, while plot 4 was dominated by pines (*Pinus*). Most of the accessible egg masses on site were greater than 30 mm on the longest axis the highest egg masses (180) of any plot of all sites were observed on Plot 3 of this site. The site also showed most evidence of new egg masses. Eleven (11) of the total egg masses observed on this plot showed evidence of new eggs. All egg masses were inaccessible due to their location on the host. Plot 2 also recorded a large egg mass count (128). However, only two (2) egg masses observed appeared to be new. Plot 1 and Plot 4 recorded 48 and 35 egg masses, respectively. One (1) probable new egg mass was observed on plot 1 and no new masses were observed on plot 4.

2.3.4 Site 3, Ilderton Rail Trail

Two (2) MKPs were created for Site 3. The MKPs were dominated by cherry (*Prunus*) and maple (*Acer*) trees as hosts. Plot 2 recorded the highest number of new and old egg masses for the entire study area.



Gypsy Moth Population Assessment April 27, 2021

Egg masses in plot 1 were 10-25 mm whereas egg masses in plot 2 were larger (greater than 30mm on the longest axis). Fourteen (14) egg masses that appeared new based on colour and texture were observed on plot 2 and six (6) egg mass were observed on plot 1.

Table 2: MKP Plot Observations

Site	Plot	Dominant Host Genus	Total Egg Masses	New Egg Masses	New Egg Masses / ha	Average Egg Mass Size
1A	1	Prunus	15	0	0	Large
	2	Quercus	101	1	100	Large
	3	Quercus	160	6	600	Large
1B	1	Acer	3	0	0	Small
	2	Acer	3	0	0	Small
2	1	Quercus	48	1	100	Large
	2	Quercus	128	2	200	Large
	3	Quercus	180	12	1200	Large
	4	Pinus	35	0	0	Medium
3	1	Acer	30	6	600	Medium
	2	Prunus	190	14	1400	Large



Population Assessment Analysis April 27, 2021

3.0 POPULATION ASSESSMENT ANALYSIS

Only 4.7% of the total egg masses observed appeared to be new egg masses. This likely indicates a decrease in the population of Gypsy moth for 2021 in the areas observed. Due to the inaccessibility of many 2020 egg masses, the size of the new egg masses could not be compared statistically. A size comparison would have provided a second parameter for population vigour to verify the comparison of the proportion of 2020 to 2021 egg masses.

Lower numbers of new egg masses were observed at Site 1A, 2, and 3 compared to old egg masses. Site 1A was treated with aerial spraying, Site 2 was treated with pheromone traps and burlap strips, and Site 3 had no known controls. It is Control methods used may have been successful in reducing the number of new egg masses, however the sharp decline in the untreated plot indicates that there was likely a decline in population not caused by anthropogenic controls. This could be caused by a combination of weather conditions, predation, and pathogens.

The overall lack of either new or old egg masses at Site 1B could be interpreted as the site not having preferred habitat or that populations have not been established yet, but the habitat is suitable. In either case it does not appear likely that this area will act as a reservoir to repopulate Site 1A in the immediate future.

Conditions leading to gypsy moth outbreaks are more commonly found in hardwood stands on ridges with south and west exposure (Gottschalk 1993; McManus and Csoka 2007). Oak and cherry trees appeared to be the preferred host species for the gypsy moth with oak or cherry dominated plots supporting greater numbers of egg masses. Therefore, it is likely that Site 1B is not preferred habitat.



Population Assessment Analysis April 27, 2021

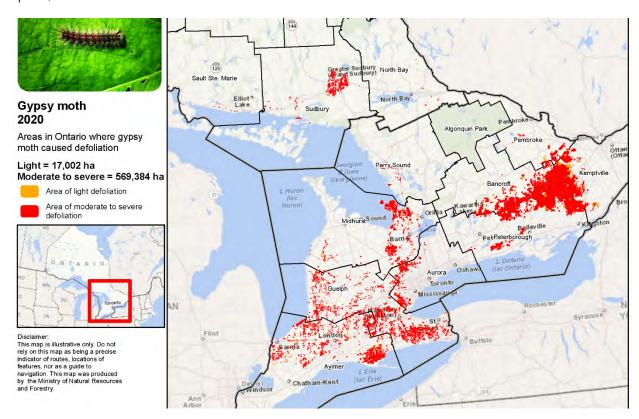


Figure 5: MNRF Gypsy Moth Monitoring Results 2020

3.1.1 Defoliation Predictions for 2021

Data from the two best predicting factors, the proportion of new to old egg masses and the size of egg masses, collected in this study are somewhat contradictory. Decline in egg masses year-over-year is a strong indicator of population decline. However, the presence of large egg masses is an indicator of population strength (McManus and Csoka 2007). The proportion of egg masses year-over-year is preferred in defoliation predictions because it is more robust given the inability to measure many of the older egg masses to a statistically significant degree. It is possible a decline in egg mass size would be observed if the 2020 egg masses were accessible for measurement.

This interpretation is in line with MNRF projections which show an overall reduction in projected defoliation in the Aylmer district. However, pockets of defoliation can occur during overall population decline as localized populations can fluctuate. Plot 2 of site 3 and plot 3 of site 2 had the highest number of new egg mass sightings and are projected to have light to moderate defoliation according to the USDA defoliation prediction model (Table 3).



Population Assessment Analysis April 27, 2021

Table 3: USDA Defoliation Prediction Model (Ganser et al., 1985)

Egg Mass Density (Em/Ha)	Defoliation Forecast	Defoliation Forecast Range (%)	Management Impacts
0	Nil	0 to 5	None
1 to 1,250	Light	6 to 25	Up to 20% Defoliation
1,251 to 3,750	Moderate	26 to 65	Nuisance and Aesthetics; Noticeable Defoliation
3,751 to 5,000	Heavy	66 to 90	Wildlife and Recreation; Growth Loss
> 5,001	Severe	91 to 100	Tree Mortality

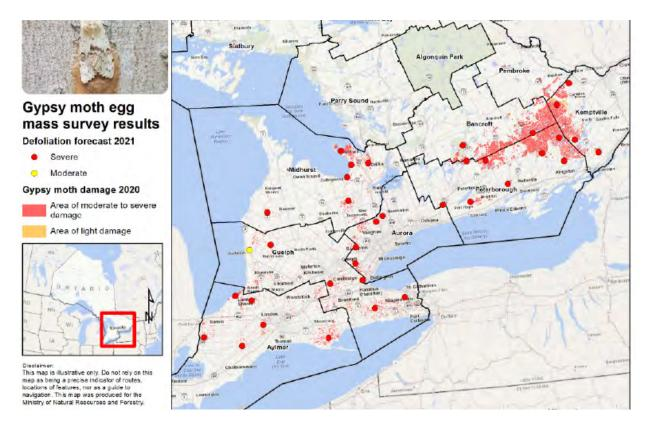


Figure 6: MNRF Gypsy Moth Projections 2021



Population Assessment Analysis April 27, 2021

3.1.2 Limitations

The intent of this study was to investigate area of gypsy moth infestation at four locations in 2020 and provide guidance on the infestation for 2021. To fulfill this objective Stantec investigated additional areas to contextualize the impacts of controls used in infested areas. In terms of statistical representation, the areas investigated are not powerful enough to accurately model the entire Municipality. The results of the Stantec survey have been interpreted within a general understanding of gypsy moth infestation cycles and MNRF projections to apply the study results to unstudied areas in the Municipality.

Gypsy moth adults have limited mobility and are not considered likely to travel long distances. European gypsy moth (*Lymantria dispar* dispar) females are incapable of sustained flight; however, females of the Asian subspecies (*Lymantria dispar* asiatica) are capable of sustained flight (Srivastava et al. 2021). The subspecies can cross breed and produce varying levels of flight capability including gliding rather than sustained flight (Srivastava et al. 2021). The caterpillar stage of the moth is generally restricted to an immediate area though they are known to travel up and down trunks of trees to avoid direct sun exposure. This means that population levels can be localized and vary somewhat separately from the overall population. Therefore, it is likely that there will be pockets of more severe outbreaks despite the projection that the overall population is declining.



Management Implications April 27, 2021

4.0 MANAGEMENT IMPLICATIONS

Gypsy moth management is based on the tolerance levels of the municipality with respect to ecological, social, and economic considerations. The tolerance level of gypsy moth outbreaks in natural woodlots that are not heavily used recreationally and have lower impacts on private residents is typically higher than the tolerance of an outbreak in a residential area. As tolerance levels vary between areas, so should the management of these areas. Considering this range of priorities, several management options are available.

4.1 PASSIVE MANAGEMENT

Passive management is the most common response to pest outbreaks and involves only the actions necessary to ensure public safety in line with the general tolerances of the municipality. This typically involves felling dead trees on public lands that are deemed hazardous to persons or property. This action would be driven by hazard identification by the public or a municipal employee. Under a passive management regime action is limited to hazard reduction with no proactive or reactive controls are utilized to modify the outcomes of an infestation.

Passive management is recommended for public woodlots that are not intensively used for recreation by the public to the point where significant ecological impacts are likely with no intervention. Significant ecological damage is considered to occur at 66% to 90% defoliation under the USDA classification (Ganser, 1985). Therefore, if a woodlot is found to be experiencing a severe outbreak of gypsy moth approaching these levels, it would be recommended to monitor the situation to develop a forecast for the following season or rely on MNRF projections. If significant defoliation is projected to occur again, a switch in management response to active management is recommended.

4.2 ACTIVE MANAGEMENT

Where tolerance of a gypsy moth outbreak is lower than current or projected levels, active management is recommended. Several options are available for effective active management and it is likely that a combination of methods is the best option. Enactment of a monitoring program is considered a critical component of any gypsy moth control or eradication program (Hajek et al 2008)

4.2.1 Control Methods for Small Outbreaks

4.2.1.1 Manual Egg Removal

Egg masses are deposited in mid-to-late summer on tree trunks, branches, logs, fences, and other stationary surfaces. These egg masses will remain in-situ until emergence the following spring. Through this period egg masses may be scraped off surfaces they are attached to and destroyed. Scraping the masses off and leaving them where they fall is typically not sufficient as the eggs may remain viable. Water mixed with detergent, vinegar, and bleach are common ways for destroying the eggs.



Management Implications April 27, 2021

This method of control is time consuming and limited to egg masses that are accessible by hand. As a result, this method is most appropriate for residents to care for single trees or relatively few trees on a lot. It may have some application for select landscape or street trees. Manual removal of egg masses does not require specialized equipment, permits, or leave anything behind on trees.

4.2.1.2 Adhesive Barriers

The objective of adhesive barriers is to intercept larvae (caterpillars) as they traverse the trunk of an infested tree. During the development stage where larvae are nocturnal feeders, and they will sometimes crawl into the leaf litter at the base of a tree to avoid direct sunlight. An adhesive barrier is created by wrapping duct tape tightly to a tree - so that caterpillars cannot crawl between the tape and the trunk – and covering the non-tacky side of the tape with a tacky substance. Avoid applying the tacky substance directly to the bark of the tree and ensure that the substance is not toxic.

This control method is less time consuming than manual removal and may allow for greater capture if many egg masses are inaccessible. However, the downsides are that the window of effectiveness is much shorter, and the barrier must be left on the tree and changed periodically to ensure it remains tacky. This method is most appropriate for residents to care for single trees or relatively few trees on a lot. It may have some application for select landscape or street trees.

4.2.1.3 Non-Adhesive Barriers

The objective of this control method is the same as that of the adhesive barriers, however the caterpillars take refuge under the barrier rather than becoming stuck to it. A 30 - 60 cm burlap strip is wound around a tree at breast heigh allowing some space between the burlap and the bark. In midday the burlap is removed and the caterpillars using it as refuge are destroyed.

For this control method to be effective the burlap must be monitored daily, and this can be time consuming to complete with many trees. However, non-adhesive barriers are easier to set up than adhesive barriers and will not leave any residue behind. As such this method is most appropriate for residents to care for single trees or relatively few trees on a lot. It may have some application for select landscape or street trees.

4.2.2 Control Methods for Moderate to Large Scale Outbreaks

4.2.2.1 Pheromone Traps

Pheromone traps are deployed during the adult (moth) stage of the gypsy moth life cycle to disrupt breeding. Male moths are capable of flight and follow pheromones to the flightless females. Pheromone traps mimic females and prevent breeding by capturing males. Pheromone traps can be deployed alongside a spraying program or utilized as an indicator to commence spraying when the density of males captured reaches an established threshold.



Management Implications April 27, 2021

4.2.2.2 Targeted Insecticide

Targeted insecticide application to the foliage of individual plants can be an effective treatment. Several insecticides are registered in Canada for the control of gypsy moths. All manufacturer recommendations, procedures, and regulations should be followed when applying insecticides. It is recommended that licensed applicators perform the application. Targeted insecticide is possible for smaller landscape trees and shrubs but impractical for large canopy trees without specialized equipment. Targeted insecticide can be partnered with adhesive and non-adhesive barrier controls.

4.2.2.3 Aerial Insecticide

Aerial insecticide control is the only control that is effective for outbreaks over significant area. *Bacillus thuringiensis var. kurstaki* (BTK) is the most common aerial application insecticide for gypsy moth in Canada. BTK is popular because of its effectiveness and highly targeted nature as it is non-toxic to most other insects (Perez et al., 2015). As an environmental bacterium rather than a chemical it has been considered safe for use in Canada. The application window is critical, and application must occur while larvae are actively feeding on foliage; this is typically in mid-to-late May in Southwest Ontario.



Recommendations April 27, 2021

5.0 RECOMMENDATIONS

Several recommendations have been developed to manage gypsy moth populations in Middlesex Centre. These recommendations are based on the outcomes of the study and common management practices. These recommendations may change based on factors including changes in gypsy moth populations, environmental conditions, and public expectations. As a result, it is recommended that objectives and recommendations be revisited periodically.

- The Municipality establish a hierarchy of public lands regarding gypsy moth tolerance. Such a
 hierarchy should establish tolerable levels of infestation based on defoliation levels (using the USDA
 guideline or similar) based on ecological, social, and economic inputs.
 - a. Passive management is recommended as the default with active management being undertaken when the infestation tolerance levels are surpassed or projected to be surpassed.
- 2. The Municipality monitor the annual gypsy moth monitoring and projections published by the MNRF.
 - Data should be used to monitor the overall population trends within Ontario and the Aylmer District.
 - Year-over-year increases in defoliation projections should be assumed to indicate potential for severe outbreaks.
- 3. The Municipality assess the effectiveness of treatments where active management of gypsy moths has occurred.
 - a. The assessment should be conducted such that a defoliation projection for the outbreak area can be established. This defoliation projection will be weighed against the tolerance levels for the location to inform management.
- 4. The Municipality continue to provide information to the public regarding options for treatment of private trees.
 - a. A database could be created for private citizens to input egg mass counts. With enough input these counts could supplement the MNRF data and monitor population dynamics.



References April 27, 2021

6.0 REFERENCES

- Canadian Food Inspection Agency. 2021. European gypsy moth. Government of Canada. Available online at: https://inspection.canada.ca/plant-health/plant-pests-invasive-species/insects/gypsy-moth/european-gypsy-moth/eng/1329836269430/1329836504450. Accessed 31/03/2021.
- Cloyd, R.A. and Nixon, P.L. 2001. Gypsy Moth: Entomology Fact Sheet NHE-153. Department of Natural Resources and Environmental Sciences, University of Illinois, Urbana, Illinois.
- Elkinton, J.S and Liebhold A.M. 1990. Population Dynamics of Gypsy Moth in North America. Annual Review of Entomology. 35: 571-596.
- Gansner, D.A., Herrick, O.W. and Ticehurst, M. 1985. A method for predicting gypsy moth defoliation from egg mass counts. *Northern Journal of Applied Forestry* 2: 78-79.
- Gottschalk, Kurt W. 1993. Silvicultural guidelines for forest stands threatened by the gypsy moth. Gen. Tech. Rep. NE-171. Radnor, PA: U. S. Department of Agriculture, Forest Service, Northeastern Forest Experiment Station. 49 p.
- Hajek, Ann, Travis Glare, and Maureen O'Callaghan, eds. *Use of microbes for control and eradication of invasive arthropods*. Vol. 6. Springer Science & Business Media, 2008.
- Liebhold, A, Elkinton, J., Williams, D., Muzika, R-M. 2000. What cases outbreak of the gypsy moth in North America? *Population Ecology* 42: 257-266.
- Mauffette, Y.; Lechowicz, M.J.; Jobin, L.J. Host preferences of the gypsy moth, *Lymantria dispar* (L.), in southern Quebec. 1983. *Canadian Journal of Forest Research* 13: 53-60.
- McManusm M. and Csoka, G. 2008. History and impact of gypsy moth in North America and comparison to recent outbreaks in Europe. *Acta Sil. Lign. Hung.* 3: 47-64.
- Naidoo, R. and Lechowicz, M.J. 2000. Effects of gypsy moth on radial growth of deciduous trees. *Forest Science*. 47: 338-348.
- Nealis, V.G. and Erb, S. 1993. A sourcebook for management of the gypsy moth. For. Can. Ont. Reg., Great Lakes Forestry Centre.
- Ontario Ministry of Natural Resources and Forestry. 1999. Gypsy Moth Egg Mass Surveys for the Woodlot Owner. Forest Health and Silviculture Section; Forest Management Branch. Available online at: https://foca.on.ca/wp-content/uploads/2017/04/Gypsy-moth-surveys-for-woodlot-owners.pdf. Accessed 31/03/2021.
- Ontario Ministry of Natural Resources and Forestry. 2021. Gypsy moth. Government of Ontario. Available online at: https://www.ontario.ca/page/gypsy-moth. Accessed 31/03/2021.



References April 27, 2021

- Perez, J., Bond, C., Buhl, K., Stone, D. 2015. Bacillus thuringiensis (Bt) General Fact Sheet; National Pesticide Information Center, Oregon State University Extension Services. http://npic.orst.edu/factsheets/btgen.html.
- Srivastava, V.; Keena, M.A.; Maennicke, G.E.; Hamelin, R.C.; Griess, V.C. 2021. Potential Differences and Methods of Determining Gypsy Moth Female Flight Capabilities: Implications for the Establishment and Spread in Novel Habitats. Forests, 12, 103. https://doi.org/10.3390/f12010103
- United States Department of Agriculture Forest Service. 2015. Gypsy Moth Population Dynamics. USDA Forest Service Northern Research Station. Available online at:

 https://www.nrs.fs.fed.us/disturbance/invasive_species/gm/biology_ecology/population-dynamics/. Accessed: 31/03/2021.



APPENDIX A

Gypsy Moth Survey Sites







